Establishment of E-waste management committee: E-Waste management committee has been set up in the college, which inspects the whole campus at the end of the session and plans for the disposal of any item that is broken or expired. Electronic goods when get defected or damaged are collected then exchanged or recycled periodically. Moreover, electronic wastes are sold to scrap dealers on the conclusion of academic session. Detailed circular of establishment of E-waste management committee is as follows:

GURU GOBIND SINGH COLLEGE		
	Sanghera (Barnala) Affliated to Punjabi University, Patiala Pb.Govt. Aided College, U.G.C 2F, 12B Approved NAAC 'B' Grade	
No:GGSC/.S.º.6.		Date: 6. / 2. / 2-20

ਜਰੂਰੀ ਸੂਚਨਾ

ਨਿਮਨ ਲਿਖਿਤ ਨਾਂਵਾਂ ਵਾਲੇ ਅਧਿਆਪਕ ਸਾਹਿਬਾਨ/ਕਰਮਚਾਰੀਆਂ ਨੂੰ ਸੂਚਿਤ ਕੀਤਾ ਜਾਂਦਾ ਹੈ ਕਿ ਉਹ ਕਾਲਜ ਦੇ ਈ-ਵੈਸਟ ਸਮਾਨ ਅਤੇ ਇਸੇ ਪਰਕਾਰ ਦੀਆਂ ਹੋਰ ਮਦਾਂ ਨੂੰ ਹਰੇਕ ਸਮੈਸਟਰ ਤੋਂ ਬਾਅਦ ਸਮਾਪਤ ਕਰਕੇ ਨਿਪਟਾਉਣ ਲਈ ਵਿਉਂਤਬੰਦੀ ਕਰਨਗੇ।

2 1022

- । ਪ੍ਰੋ ਗੁਰਪ੍ਰੀਤ ਕੈਰ (ਕੰਪਿਊਟਰ ਵਿਭਾਗ) 🖉 🖧
- 2 ਸ:ਇੰਦਰਜੀਤ ਸਿੰਘ (ਅਕਾਉਟੈਂਟ)
- 3 ਸ: ਤਾਰਾ ਸਿੰਘ (ਲਾਈਬ੍ਰੇਰੀ ਅਟੈਂਡੈਂਟ) ਕੁਨਾ 🕬
- 4 ਸ਼੍ਰੀ ਕੈਲਾਸ਼ ਚੰਦ

Detailed information about compost pits and waste collection Bins:

The waste material of campus is including horticulture waste in majority. Dead cum dry leaves and clipped plants are collected and reused for composed unit. For these purpose two pits has been constructed in campus ground. Furthermore, the produced manure is utilized as a natural fertilizer. Various geotagged photographs of collection of agricultural waste and compost pits are as follows:












Multiple Bins are used to collect the wastage from the various blocks of the campus. Small bins are hanged on the pillars of the corridors in the front of classrooms. Big bins are used to collect the dead leaves and other agricultural waste material from the various parks. Geotagged pictures of some bins are as follows:







Google

E, opposite side , Gtb Luxury Wedding Cars Point, Sanghera, Punjab 148101 Latitude 30.4053° N Longitude 75.5659° E, Sanghera, Punjab 148109, India Lat N 30° 24' 23.9616" Long E 75° 33' 57.4632" 17/05/21 11:53 AM

